EMERGENCY EVACUATION PLAN FOR SOLSTICE

Located in Section 13, Township 6 South, Range 69 West, Township 6 South, Range 68 West of the 6th Principal Meridian Douglas County, CO

Prepared For:

Mirabelle Metropolitan District No. 1 c/o White Bear Ankele Tanaka & Waldron 2154 E. Commons Avenue, Suite 2000 Centennial, CO 80122

Prepared By:

JR Engineering, LLC

7200 South Alton Way Suite C400 Centennial, CO 80112 (303) 267-6220 Contact: Aaron Clutter

June 26, 2020

TABLE OF CONTENTS

I. I	NTRODUCTION	3
A.	Purpose	3
В.	SITE LOCATION	3
C.	DESCRIPTION OF PROPERTY	4
II. E	EMERGENCY EVACUATION PLAN	5
A.	WARNING NOTIFICATION SYSTEM & PROCESS	5
В.	Pre-Evacuation - Procedures & Responsibilities	5
C.	EVACUATION WARNING - PROCEDURES & RESPONSIBILITIES	6
	CRENCES	

I. INTRODUCTION

A. **Purpose**

The purpose of this document is to outline the emergency evacuation plan and procedures for the Solstice Subdivision in the event of a catastrophic rainfall and flood event. The subsequent sections within this report identify the appropriate time for evacuation actions, the standard procedures that must be implemented in the event such situation arises, and the Solstice evacuation routes.

B. Site Location

The proposed development henceforth referred to as "Solstice" is located in Section 13, Township 6 South, Range 69 West of the 6th Principal Meridian. The Solstice site is bound by Chatfield State Park on is north, east, and west sides. Solstice is bounded to the south by two existing subdivisions: Braley and Sunshine Acres. The property lies north of West Titan Road and west of U.S. Highway 85 (South Santa Fe Drive).

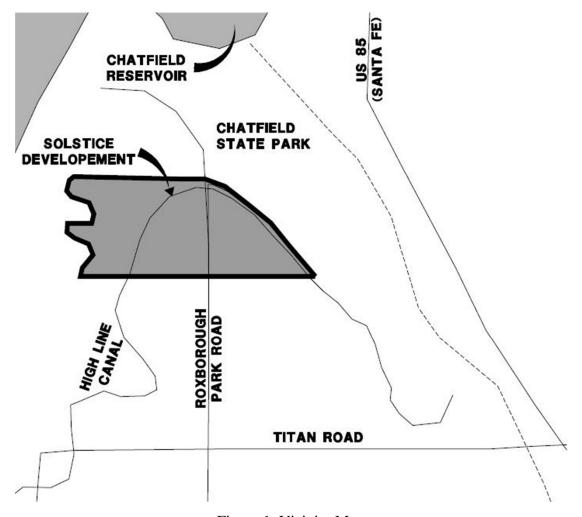


Figure 1. Vicinity Map

C. **Description of Property**

The Solstice subdivision consists (or will consist of) of 1,100 single family detached homes, two amenity facilities, a Douglas County School, and a sanitary sewer lift station managed by Centennial Water and Sanitation District.

The site is shown on the Federal Emergency Management Agency (FEMA), Flood Insurance Rate Map (FIRM) Community Panel No. 08035C0015F & 08035C0018F, revised September 30, 2005 for Douglas County. The site lies within Zone X which is the flood insurance rate zone that corresponds to areas outside the one percent annual chance floodplain (100-yr storm).

A portion of Solstice west of the High Line Canal lies above the Chatfield Reservoir dam spillway elevation (elevation 5500.0), and beneath the Maximum Reservoir Level elevation (elevation 5521.6 NGVD29). This range of elevations correlates to Zone 5 of Chatfield Reservoir. This evacuation plan has been created as a precautionary plan for those homes located within Zone 5. However, in the community interest, the plan shall apply to all homes within the entire Solstice development.

II. EMERGENCY EVACUATION PLAN

A. Warning Notification System & Process

The Solstice development is a flood warning plan participant within the ALERT automated flood detection network. The Alert System (Flash Flood Prediction Program – F2P2) provides notification to the Douglas County Office of Emergency Management regarding potential flood threats. In the event that the Douglas County Office of Emergency Management determines the need for either a Pre-Evacuation Message or an Evacuation Order, the Douglas County Office of Emergency Management will notify residents within the affected area in accordance with its current policies and procedures for such emergency events.

The *Evacuation Route Map* located within the Appendix of this report has been developed to outline the evacuation route to be used by Solstice residents in the event an evacuation of the Solstice development is ordered. The District shall maintain a copy of the Evacuation Route Map on its website.

B. Pre-Evacuation - Procedures & Responsibilities

The following procedures shall be implemented by their respective personnel when the Douglas County Office of Emergency Management determines that the Solstice area is subject to pre-evacuation, as determined in accordance with its current policies and procedures for such emergency events.

Douglas County

• The Douglas County Office of Emergency Management shall be responsible for notifying Solstice residents of any pre-evacuation determination or procedures, in accordance with its current policies and procedures for such emergency events.

Mirabelle Metropolitan District No. 1

• The District shall provide notice to utility providers of the issuance of the pre-evacuation so that such utility providers can be ready for a potential utility shutoff in the event an evacuation is ordered.

Utility	Provider Contact		
Electric	Xcel Energy		
	Rep, Christopher Major: 303-913-0086		
Gas	Xcel Energy		
	Katie Fuhr: 303-571-3365		
Sanitary Lift Station	Centennial Water & Sewer District		
	Ryan Edwards: 303-791-0430 x (4907)		

Solstice Residents

- Tie down any floatables on their property
- Remove all vehicles from their property.

• Turning off main gas and electricity connections to house

It is strongly advised individual households develop an emergency plan that aligns with the Douglas County Office of Emergency Management planning. These plans can be found on their website: http://www.dcsheriff.net/sheriffs-office/divisions/emergency-management/

C. Evacuation Warning - Procedures & Responsibilities

The following procedures shall be implemented when an evacuation has been ordered by the Douglas County Office of Emergency Management, in accordance with its current policies and procedures for such emergency events:

Douglas County

- Douglas County shall be responsible for notifying Solstice residents of any evacuation order that is issued, in accordance with its current policies and procedures for such emergency events.
- Direct traffic as necessary to facilitate the evacuation.
- Provide any updates to the recommended evacuation routes as changes in circumstances or conditions warrant.
- Open shelters and provide necessary needs as required.

Mirabelle Metropolitan District No. 1

• Contact utility providers and request utility and facility shutdown to evacuated areas.

Utility	Provider Contact
Electric	Xcel Energy
	Rep, Christopher Major: 303-913-0086
Gas	Xcel Energy
	Katie Fuhr: 303-571-3365
Sanitary Lift Station	Centennial Water & Sewer District
	Ryan Edwards: 303-791-0430 x(4907)

Solstice Residents

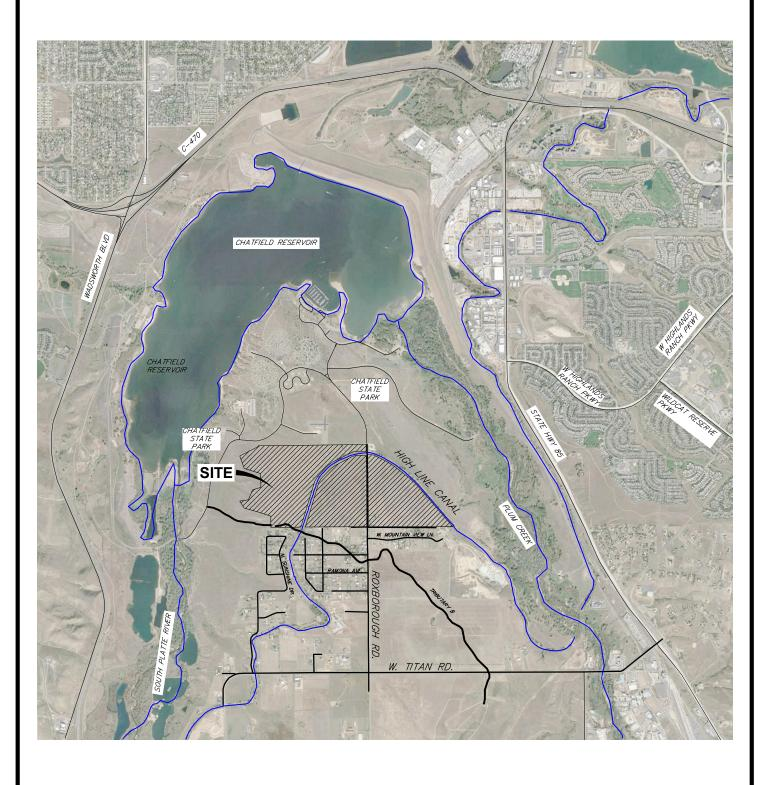
• Evacuate the Solstice development as outlined on the *Evacuation Route Map* located within the Appendix of this report.

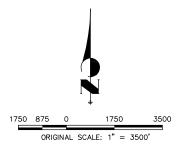
REFERENCES

- 1. <u>CENWD-MT-E Regulation No. NWDR 1110-2-5 Land Development Guidance at Corps Reservoir Projects;</u> U.S. Army Corps of Engineers, April 30, 2004.
- Chatfield Dam and Lake Antecedent Flood Study Final Report, Tri-Lakes
 Reallocation Feasibility Study; U.S. Army Corps of Engineers, December 2005.
- 3. <u>Chatfield Dam and Reservoir Feasibility Study</u>; U.S. Army Corps of Engineers, December 2006, updated December 2008.
- 4. Chatfield Reservoir Storage Reallocation Final Integrated Feasibility Report and Environmental Impact Statement; U.S. Army Corps of Engineers, July 2013.
- 5. <u>Flood Insurance Rate Map 08035C0018F</u>; Federal Emergency Management Agency, September 30, 2005.
- 6. <u>Flood Insurance Study, Arapahoe County, Colorado, and Incorporated Areas;</u> Federal Emergency Management Agency, February 17, 2017.
- 7. Flood Insurance Study, Douglas County, Colorado, and Incorporated Areas; Federal Emergency Management Agency, February 17, 2017.
- 8. Phase II Drainage Report for Solstice; JR Engineering, LLC, May 2, 2017.
- 9. Storm Drainage Design and Technical Criteria Manual; Douglas County, July 2008.
- 10. <u>Urban Storm Drainage Criteria Manual</u>; Urban Drainage and Flood Control District, Latest Revision.

APPENDIX

- 1. VICINITY MAP
- 2. EVACUATION ROUTE MAP
- 3. EMERGENCY CONTACT NUMBERS AND FREQUENCIES
 - 4. FIRM MAP
 - 5. SOLSTICE DEVELOPMENT MAP
 - 6. CHATFIELD RESERVOIR POOLS AND FLOODPLAINS
 - 7. SOLSTICE INDUNDATED LOT COUNT EXHIBIT

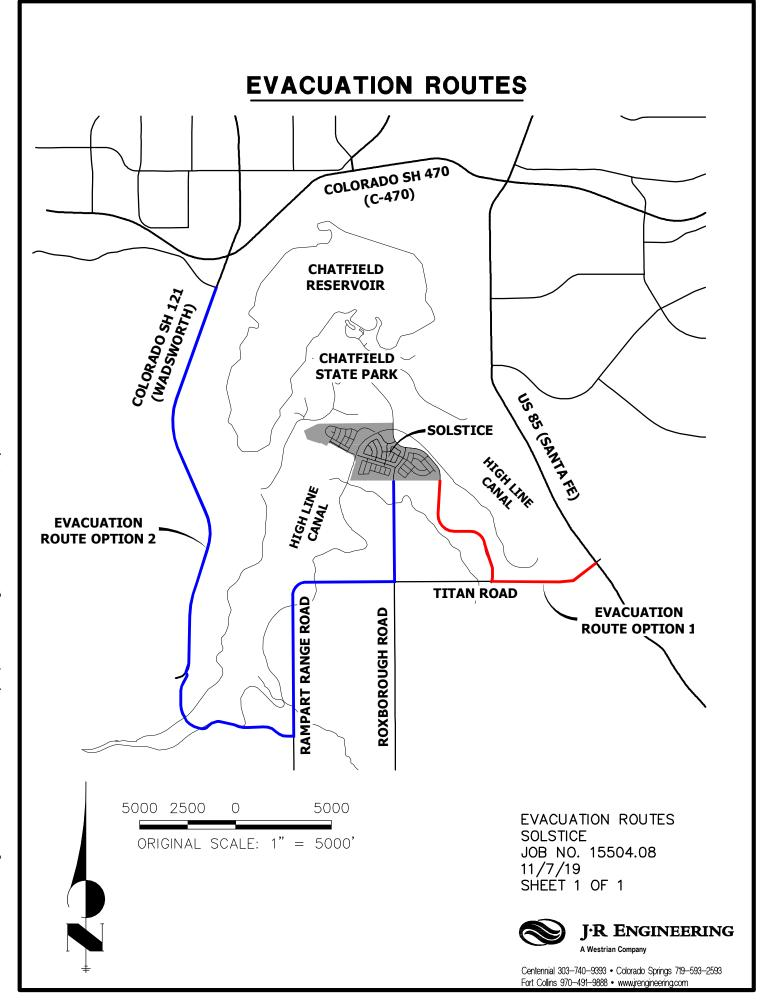




VICINITY MAP SOLSTICE LAND DEVELOPMENT PROPOSAL JOB NO. 15504.01 JULY 28, 2017 SHEET 1 OF 1

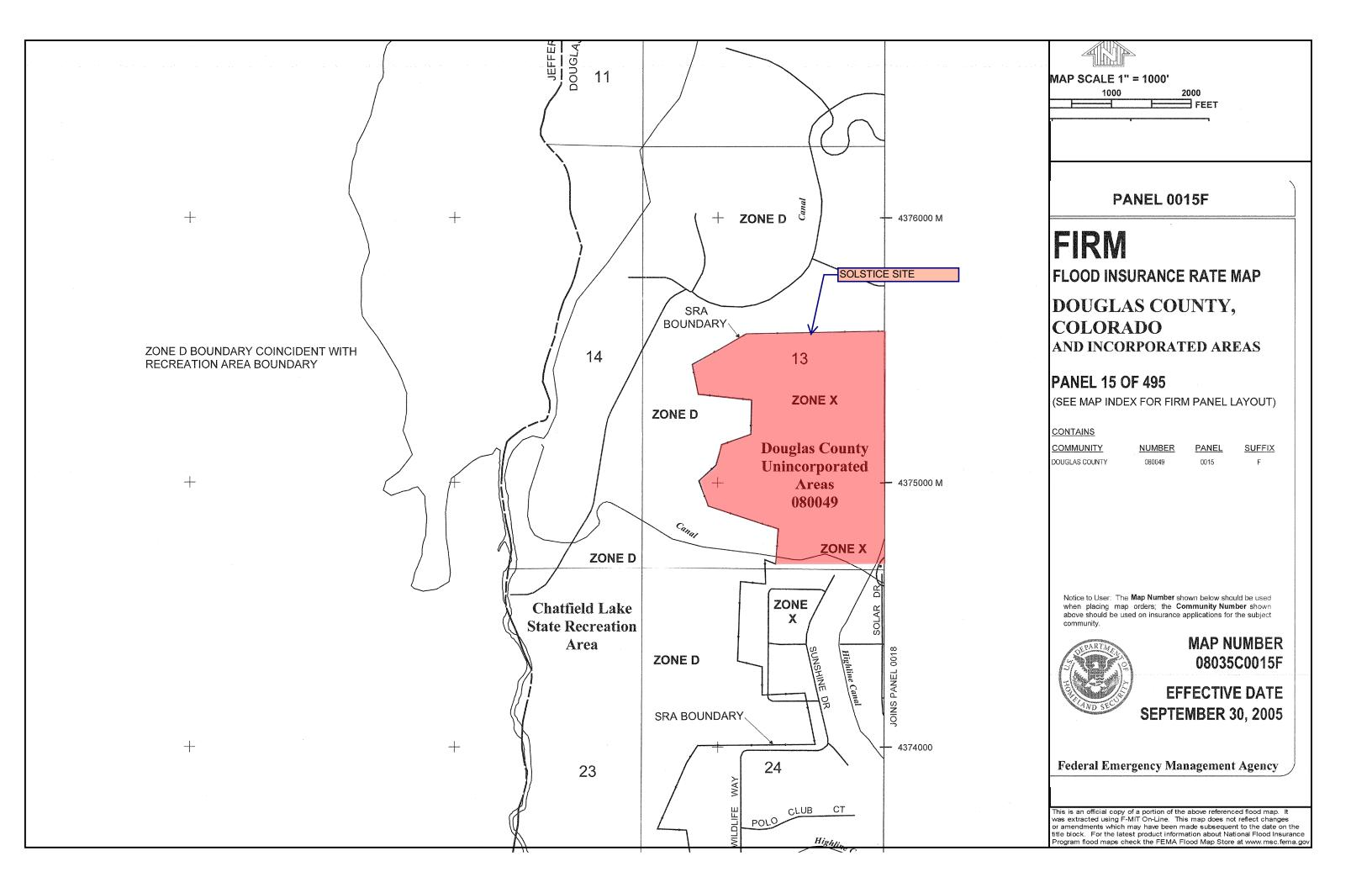


Centennial 303-740-9393 • Colorado Springs 719-593-2593 Fort Collins 970-491-9888 • www.jrengineering.com

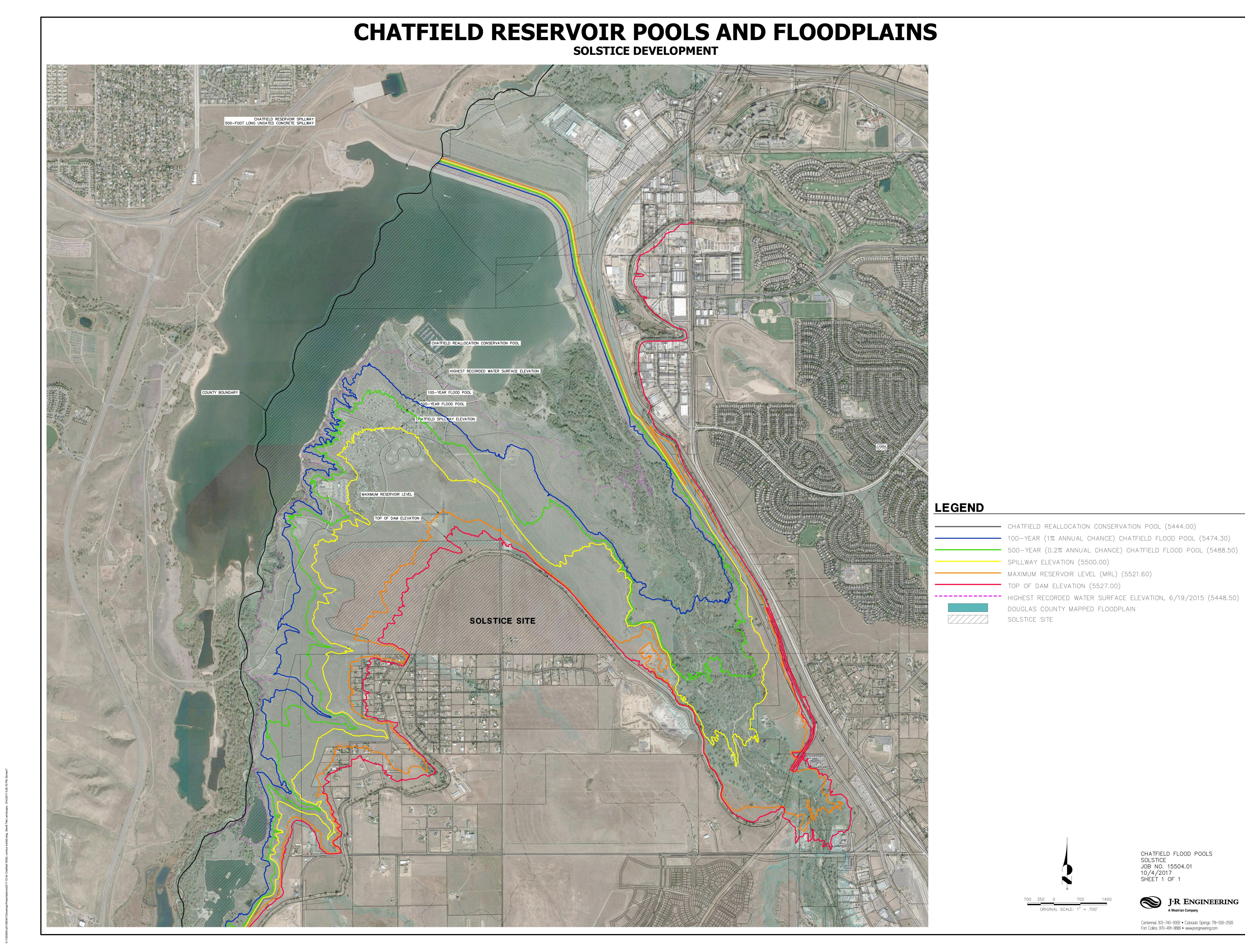


TELEPHONE NUMBERS AND RADIO FREQUENCIESThe following page contains pertinent telephone numbers and radio frequencies in the event of an emergency

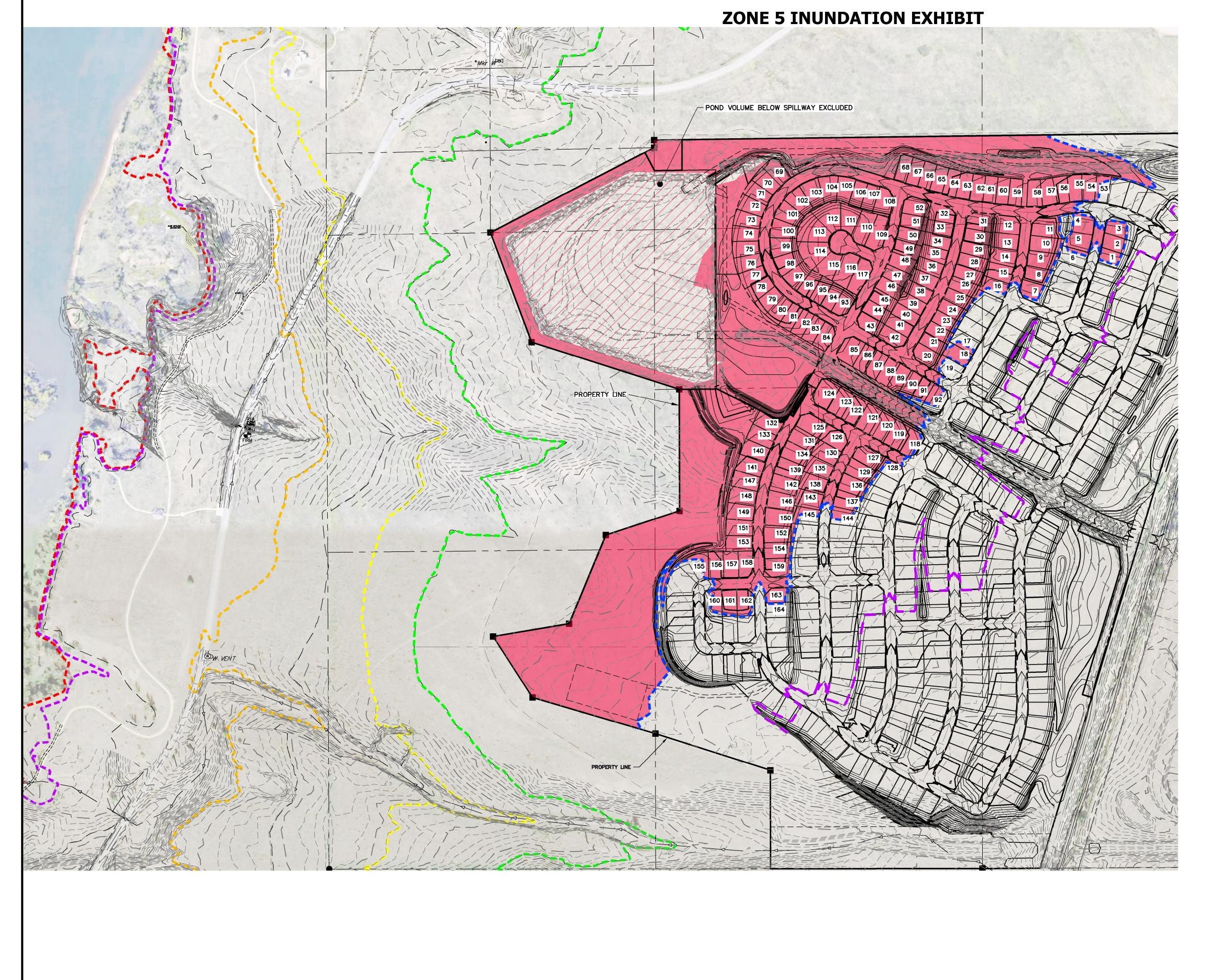
Organization * Douglas County Communications and Public Affairs Douglas County Emergency Management Douglas County Sheriff's Office emergency line South Metro Fire Protection District West Metro Fire Protection District	303-660-7589 303-660-7505 303-660-7500 720-258-8911 303-969-0245	
* Skyview Weather (for relay to Lakewood)	303-688-9175	
* National Weather Service (NWS)		
coordination (duty forecaster)	303-494-4479	
severe weather reports		
administration		
public weather information		
* Urban Drainage and Flood Control District (UDFCD)		
UDFCD Private Meteorological Service (PMS)		
UDFCD Flood Prediction Center (FPC)	303-458-0789	
Skyview Weather		
Genesis Weather Solutions		
Commonly Shared Emergency Radio Frequencies	. "	460 405
CLEER "Colorado Law Enforcement Emergency Rad	10	460.425
FERN "Fire Emergency Radio Network"	•••••	154.280
NLEC "National Law Enforcement Channel"		155.475
Other Radio Frequencies		
NOAA Weather Radio (Denver)		162.550
NWR alternate 1 (Longmont/Mead)		
NWR alternate 2 (Fort Collins)		
Ham severe weather spotter network		
Alternate		
Websites		
ALERT System (public use) http://alert.udfcd.org		
ALERT System (public safety agency use only) http://	alert2.udfcd.org	
* Principle contact for PMS (Genesis Weather Solutions with 2009)		s the PMS for

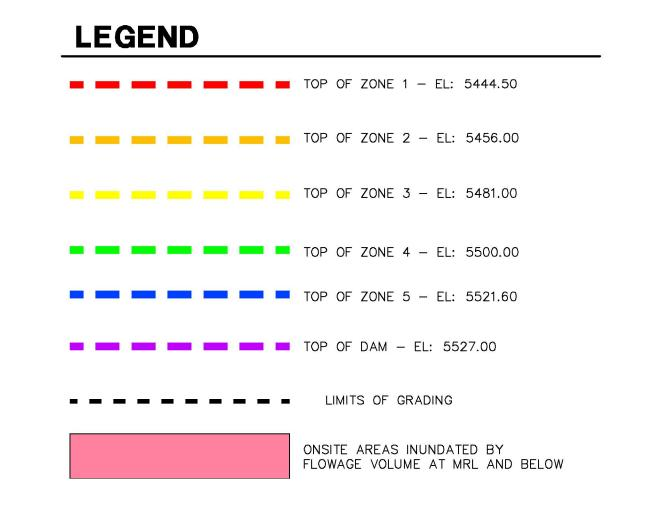


0000.all\1550408\Drawings\Presentations\Evacuation Plan\2019-11-7 Entire site.dwg, 24x36 Title Landscape, 11/7/2019 11:14:57 AM, KuyersB



SOLSTICE



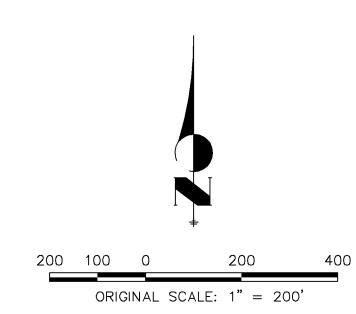


	ZONE 5 FLOWAGE VOLUME UNDER MRL			
		VOLUME		
		(CY)	(Ac-Ft)	Δ* (Ac-Ft)
[1]	EXISTING GRADE	887,173	549.9	
[2]	PROPOSED GRADE (EXCLUDING HOUSES AND POND)	1,089,226	675.1	+125.4

*Comparison of Proposed Conditions Flowage to Existing Flowage Volume, Row [1]

	ONSITE EARTHWORK COMPARISON				
		VOLUIVIE			
		CUT (CY)	FILL(CY)	NET (CY)	Δ* (CY)
[1]	EXISTING GRADE VS. PROPOSED GRADE	433,364	165,726	267,638 (CUT)	

TOTAL LOTS INUNDATED UNDER MRL: 164



FLOWAGE VOLUME SOLSTICE JOB NO. 15504.08 11/7/2019 SHEET 8 OF 8



Centennial 303-740-9393 • Colorado Springs 719-593-2593 Fort Collins 970-491-9888 • www.jrengineering.com